#### **Spring Run**

4.4 mi Round Trip

Enjoy an easy ride down the bike path at Spring Run, with a rewarding hill at the end.



Head South on Case Center Dr. towards Perimeter Rd Left onto Perimeter Road

Continue Straight onto Pedestrian Bridge towards 3rd St

**Continue straight** onto 3rd St

Continue straight onto East Ave, crossing Rt. 50

L onto Spring Run Trail (Past Excelsior Ave)

**Continue along** Spring Run for 1 mile until end of trail

Reverse directions back to campus

### **Neighborhood Ride**

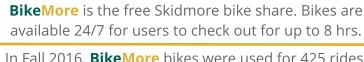
2 mi Round Trip

Explore North Broadway and Greenfield Ave on a quick ride.

Left onto Perimeter Road **Right** onto Broadway Entrance Rd R onto North Broadway R onto Greenfield Ave L onto Clement Ave R onto Clinton St

**Head** towards Perimeter Road

R onto Skidmore Entrance Rd Keeping R onto Perimeter Rd 106 ft elevation gain L onto Case Center Drive



In Fall 2016, **BikeMore** bikes were used for 425 rides, saving over a thousand pounds of greenhouse gas emissions while promoting an active Skidmore community.



### **Rules of the Road**

Obey traffic laws

Use bike lanes if available, avoid riding on sidewalks

Use lights for night riding

Wear a helmet (available in Campus Safety)

Be Visible, Aware, and Predictable

Use arm signals



Questions or inquiries about

BikeMore, email: bikemore@skidmore.edu

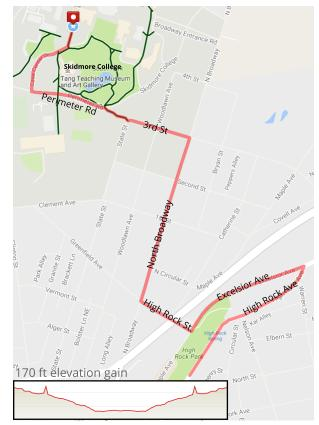
or visit the Skidmore Sustainability Office in Wiecking Hall



#### **High Rock Park**

3.4 mi Round Trip

What better way to check out the Saratoga Farmer's Market (May-Oct Sat. 9am-1pm) than on a bike!?



**Head South** on Case Center Dr towards Perimeter Rd

Left onto Perimeter Road

**Continue Straight** onto Pedestrian Bridge towards 3rd St

**Continue straight** onto 3rd St

**Right** onto N. Broadway

L onto Rock St, crossing Rt 50

**L** onto Excelsior Ave

R onto High Rock Ave

Arrive at High Rock Park

# Saratoga Spa State Park, Washington Baths

7 mi Round Trip

Ride around SPAC, the scenic park roads, or check out the Washington Baths for the Saratoga Farmer's Market (Winter: Sat 9am-1pm) and the Spa City Market (All Year: Sun 10am-2pm)



Head South on Case Center Dr. towards Perimeter Rd

**Right** onto Perimeter Road

**Left** onto Clinton Entrance

**L** onto Clinton St.

L onto Division St.

**R** onto Franklin St.

**Continue straight** to follow S. Franklin St

L onto Beekman St

Straight onto Railroad Run

**Cross** Ballston Ave

**L** onto path (East)

**R** towards Avenue of the Pines

L onto Avenue of the Pines

**L** into Washington Baths

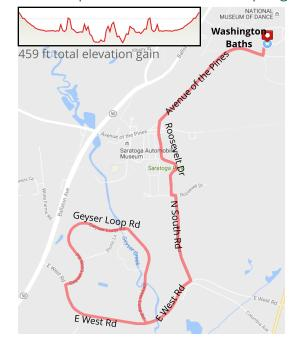
Reverse directions back to campus

See "Further Exploring in Saratoga Spa State Park" for more park rides

# **Further Exploring in Saratoga Spa State Park**

5 Mile Add-on | 11.5 Miles Total From Campus

Park Loop road offers a beautiful ride, with a few hills, passing numerous picnic areas and natural springs.



## **Starting at the Washington Baths**

(See Spa State Park Directions to start from Skidmore)

**Right** onto Avenue of the Pines

**Left** onto Roosevelt Dr, briefly keeping left onto Roosevelt Dr after the tennis courts

R onto N South Rd

**R** onto E West Rd (following signs for Picnic Loop Rd)

R onto Geyser Loop Rd

L onto E West Rd (to complete the loop)

L onto N South Rd

L onto Roosevelt Dr

R onto Avenue of the Pines

Follow Spa State Park directions back to Skidmore