## Skidmore College Campus Tree Care Plan, 2024 - 2029

## **Purpose**

The purpose of the Skidmore College Tree Care Plan is to outline general tree care, management, and procedures to maintain the integrity of our forest community and natural ecosystems. The plan includes both policy from the City of Saratoga Springs' 2021 Unified Development Ordinance and further guidance for campus operations. The plan will:

- Enhance species diversity and improve resiliency among Skidmore's tree community;
- Provide educational opportunities for College community members;
- Maintain and/or enhance the natural aesthetics of the Skidmore College campus; and
- Ensure campus trees are maintained using informed management practices that reinforce the safety of the campus community and the health of College-owned trees and shrubs.

## **Responsible Parties**

The Skidmore Grounds Department under Facilities Services will lead the maintenance of most campus tree work or will consult with contractors to ensure the policies and procedures outlined in this plan are understood and followed. In addition, the goals listed below identify specific responsible parties. This plan is discussed and enforced through bi-annual Campus Tree Advisory Committee meetings.

# **Campus Tree Advisory Committee Representatives and Roles**

As identified in the Tree Campus Higher Education Standards, the Committee includes: student(s), faculty, Facilities Management, and community member(s). In addition, the committee should include representation from the GIS Center for Interdisciplinary Research and be chaired by Sustainability Office staff. The group will meet at least twice a year, once in the Fall Semester and again in the Spring. The agenda will include, and is not limited to, the list below:

Fall Meeting: November	1.	Share updates from Summer North Woods Stewards, including annual tree inventory updates
	2.	Review upcoming Tree Campus USA Submission, with attention to removed trees and tree care spend
	3.	Assess progress on goals and identify next steps
	4.	Roundtable updates pertaining to campus trees, North Woods,
		and/or undeveloped lands (i.e. ongoing research projects, tree
		planting plans, and Facilities' project-related tree planting/removal)
Spring Meeting: February	1.	Plan and discuss Arbor Day event(s)
	2.	Assess progress on goals and identify next steps
	3.	Roundtable updates pertaining to campus trees, North Woods,
		and/or undeveloped lands (i.e. ongoing research projects, tree
		planting plans, and Facilities' project-related tree planting/removal)

## **Tree Care Practices**

## **Planting**

Tree and shrub species will be selected using a variety of criteria and will adhere to the College's commitment to planting non-invasive species on the developed portions of campus. We will plant trees in accordance with ANSI A300: Tree, Shrub, and Other Woody Plant Maintenance- Standard Practices (Planting and Transplanting). Native plants will be primarily selected from the list of the City of Saratoga Springs recommended species in Appendix A and supplemented with climate/pest resilient native additions. The College will aim to plant a wide variety of species to enhance the diversity and resiliency of our tree and shrub communities.

# Landscaping

Newly planted trees will be mulched within 48-hours of initial planting, and in accordance with the ANSI A300: Tree, Shrub, and Other Woody Plant Maintenance- Standard Practices (Planting and Transplanting). No mulch will be placed within four inches of the tree or shrub trunk, nor will mulch be left on sidewalks, roadways, curbs, or other structures.

### Maintenance

The Skidmore College Grounds Department will oversee the regular maintenance of the College's trees and shrubs, or will delegate the work to a certified contractor. The Grounds Department will be responsible for surveying and inspecting campus trees and shrubs and developing maintenance schedules. Routine maintenance includes watering and fertilizing recently planted trees or shrubs.

### Pruning

All pruning will follow the ANSI A300: Tree, Shrub, and Other Woody Plant Maintenance-Standard Practices (Pruning). Pruning will be conducted as needed and will be prioritized using data collected from campus trees and shrub surveys. Additional pruning may be conducted through forestry coursework.

#### Removal

Skidmore will remove trees that have been identified as a hazard to public safety or pose a significant risk to property as soon as possible. Trees will be removed below grade and the area will be restored.

Trees or shrubs with health or pest concerns will be removed as budget allows, and priority will be assigned to those that pose the greatest risk to the health and safety of our campus and plant communities. If a tree or shrub is removed due to poor health or pest related issues, all material will be transported or remediated.

## **Catastrophic Event Management**

In the case of a major weather event that causes severe or significant tree damage such as high wind, ice, heavy snow, trees will be categorized, prioritized, and removed based on its proximity to high use areas, the level of risk it poses to people or structures, and the severity of damage. Once safety issues have been addressed, Facilities or a certified arborist will assess

and recommend a plan that includes removal and restoration of damaged trees. The Campus Tree Advisory Committee will be updated of these events at semi-annual meetings.

#### **Protection and Preservation**

Tree protection and removal is informed by the City of Saratoga Springs 2021 Unified Development Ordinance, Article 11. Landscape, Appendix B. Sections of note:

### "11.9.A Tree Preservation

Existing significant trees should be preserved to the maximum extent feasible. Where preservation is not feasible, trees that are removed should be replaced on-site with comparative native trees that will provide the same benefit in accordance with this section...

## 11.9.G. Construction Protection

The following standards must be detailed in the plan set and followed during construction to protect significant trees:

- 1. During construction all standards from the following must be implemented and followed to protect significant trees:
  - a. ANSI A300 (Part 5)-2012: Management of Trees and Shrubs During Site Planning, Site Development, and Construction, most current edition.
  - b. International Society of Arboriculture Best Management Practices (BMP)
  - Managing Trees During Construction, most current edition.
- 2. During construction, the applicant must prevent the cleaning of equipment or material or the storage and disposal of waste material, such as paints, oils, solvents, asphalt, concrete, motor oil, or any other material, potentially harmful to the tree within the required protection zone of any protected tree. Nothing within this section is interpreted as an authorization to ignore or violate applicable federal or state hazardous waste laws.
- 3. Trees located on public property, including the tree belt, must be protected and may not be cut, damaged, or removed without first obtaining approval from the Department of Public Works."

Further, before construction, a site walk-thru will be scheduled between a representative of Facilities Services and the contractor to determine protection expectations and to assess preconstruction site conditions. The Skidmore College representative and contractor are expected to discuss potential issues related to overhanging branches and storage/staging of construction materials and equipment within a protected zone.

All excavated material in a protected zone shall be back-filled with only clean and suitable soil. If possible, native soil from the site will be returned. If native soil cannot be returned, the replacement soil should match the existing soil profile.

## **Prohibited Practices**

The following prohibited practices should be followed by contractors and Skidmore College members, including employees, students, and visitors:

- moving or removing tree protection barriers;
- nailing or screwing items into plants, unless authorized by the College;
- chaining, bolting, or locking items, including machinery, bicycles, or other equipment to plants, unless authorized by the College;
- storing materials or equipment within protected zones;
- unauthorized excavation or trenching within protection zones;
- unauthorized filling within protection zones;
- dumping construction materials or waste;
- unauthorized cutting, removal or scraping of bark, or breaking of branches;
- unauthorized transplanting or removal of plants.

# **Communication Strategy**

We will share Skidmore's participation in the Tree Campus USA program and during campus tours and by publishing announcements in the Skidmore Weekly Bulletin and other all-College communications. The College's membership in Tree Campus USA will be made visible on the College's Sustainability Office website.

We will share the Tree Care Plan with all project managers, and the practices and procedures set in this plan will be considered during project development.

## **Goals and Targets**

Goal	Responsible Party/ies
1. Support community engagement with annual spring Arbor	Sustainability Office
Day tree planting, maintenance of North Woods accessible	
trail, and broader Saratoga community partnerships	
2. Maintain campus tree inventory with public online access	Sustainability Office & GIS
	Center for Interdisciplinary
	Research
3. Explore opportunities to use campus as a living laboratory	All Committee Members
and for climate action (i.e. urban tree and carbon	
sequestration research, miscellaneous research with ESS	
Capstones, public-facing QR codes for campus trees, campus as	
an arboretum, etc.)	

Adopted November 27, 2023 by Campus Tree Advisory Committee Members:
Charlie Bettigole, Director of the GIS Center for Interdisciplinary Research
Brendan French, Grounds, Fleet, and Mason Supervisor
Gucci Ginsburg '24
Jennifer Natyzak, Assistant Director of Sustainability Programs
Tarah Rowse, Director of Sustainability Programs and Assessment
Kurt Smemo, Director and Associate Professor of the Environmental Studies and
Sciences Program

Appendix A. City of Saratoga Springs Approved Species List

		ייייייי	and Carlings	א ההווהוה א	and a lie			
SMALL TREE SPECIES: Mature hei	SMALL TREE SPECIES: Mature height less than 35 feet tall; Approved	d for planting under low overhead utility lines	inder low ove	erhead utilit	y lines			
Common Names	Scientific Name	Height	Tree Size	Treelawn Width	Canopy	Spacing from	Native	Approved under utility
American Hornbeam	Carpinus caroliniana	30'	S	3'≤	20-30'	13'	Native	Yes
Crabapple	Malus species	15-30'	S	3'≤	10-20'	10'	Native	Yes
Eastern Redbud	Cercis canadensis	20-30'	S	3'≤	20-30'	13'	Native	Yes
Flowering Dogwood	Cornus florida	20-30'	S	3'≤	15-25'	10'	Native	Yes
Pagoda Dogwood	Cornus alternifolia	15-25'	S	3'≤	15-25'	12'	Native	Yes
Serviceberry; Shadblow	Amelanchier species	20-30'	S	3'≤	15-25'	12'	Native	Yes
Showy Mountain Ash	Sorbus decora	25	S	3'≤	20'	10'	Native	Yes
Thornless Cockspur Hawthorn	Crataegus crus-galli v. inermis	15'	S	3'≤	20'	10'	Native	Yes
MEDILIM TREE SPECIES: Mature	MEDILIM TREE SDECIES: Mature height hetween 35 feet and 60 feet tall. Annroyed for treelawn widths of 3	tall. Approved	for treelawr	widths of a	feet to 5 feet			
				Treelawn	Canony	Spacing from		Approved under utility
Common Names	Scientific Name	Height	Tree Size	Width	Spread	obstructions	Native	lines
American Hophornbeam	Ostrya virginiana	40-50'	3	3 - 5	20-30'	13'	Native	NO
Black Birch	Betula lenta	50	. ≤	4-5	40.	20	Native	NO
Black Tupelo	Prunus serotina  Nyssa sylvatica	45-55'	_ ≤ ≤	ω 4- 	25-35'	15'	Native	NO O
Common Hackberry	Celtis occidentalis	40-60'	3	4-5'	50-60'	25'	Native	NO
Ginkgo (male only)	Ginkgo biloba	50-60'	≤	3-5	30-40'	17'	not native	NO
Kentucky Coffeetree	Gymnocladus dioicus	45'	3	3-5-	35	17'	Native	NO
Littleleaf Linden	Tilia cordata	30-40'	<b>S</b>	3-4	20-30'	13'	not native	NO
River Birch	Betula nigra	40-50'	3 3	3-4	30-40'	17'	Native	NO O
Vellow Birch	Betula alleghaniensis	70'-100'	≤ :	۲- ۱	35-50	20'	Native	No 6
Yellowwood	Cladastris kentuckea	40-50'	≤	3-5-	40'	20'	Native	NO
LABOR TREE CRECIES: Matter bai			the of E foot					
Common Names	Common Names Scientific Name Height Tree Size Width	Height	Tree Size	Treelawn Width	Canopy	Spacing from obstructions	Native	Approved under utility
American Basswood; Linden	Tilia americana	60-70'	_	5'<	35-45'	20'	Native	NO
American Sycamore	Platanus occidentalis	70-80'	_	5'<	50-60'	25'	Native	NO
Chestnut Oak	Quercus montana	60'	_	5'<	30-40'	17'	Native	NO
London Planetree	Platanus x acerifolia	60-80'	_	5'<	60-70'	30'	not native	NO
Northern Red Oak	Quercus rubra	60-70'	_	5'^	40-50'	25'	Native	NO
Pin Oak	Quercus palustris	50-60'	_	5'^	40-50'	30'	Native	NO
Sawtooth Oak	Quercus acutissima Carruthers	1 0	-	. 5	40.	20'	Native	NO
Scarlett Oak	Quercus coccinea	50 70'		<u>n</u> ∪	3E /JE'	17	Native	<u> </u>
Swamp White Oak	Quercus hicolor	50-60'		ν . Σ	45-55	26'	Native	N 6
Tulip Poplar; Tuliptree	Liriodendron tulipifera	70-90'	_	5'<	40-50'	25'	Native	NO
White Oak	Quercus alba	70-90'	_	5'<	80'	35'	Native	NO
Yellow Buckeye	Aesculus flava	65'	_	5'<	30'	15'	Native	NO

## Article 11. Landscape

- 11.1 SELECTION, INSTALLATION AND MAINTENANCE OF LANDSCAPE
- 11.2 LANDSCAPE DESIGN STANDARDS
- 11.3 PLANNING BOARD EXCEPTIONS TO LANDSCAPE STANDARDS
- 11.4 REQUIRED SITE LANDSCAPE
- 11.5 REQUIRED PARKING LOT LANDSCAPE ABUTTING A STREET
- 11.6 REQUIRED PARKING LOT INTERIOR LANDSCAPE
- 11.7 BUFFER YARD REQUIREMENTS
- 11.8 STREET TREES AND ON-SITE TREES
- 11.9 TREE PRESERVATION

### 11.1 SELECTION, INSTALLATION, AND MAINTENANCE OF LANDSCAPE

#### A. Selection

- 1. All plants must meet minimum quality requirements and be free of defects, of normal health, height, leaf density, and spread as defined by the American Standard for Nursery Stock, ANSI Z60.1, latest available edition, American Horticulture Industry Association (AmericanHort).
- **2.** All plant materials must be capable to withstand the seasonal temperature variations of east-central New York (USDA Temperate Zone 2-5a), as well as the individual site microclimate.
- 3. The use of species must be chosen from the City's approved species list, which will be adjusted periodically.
- **4.** The use of native perennial vegetation is encouraged, which offers many valuable ecological benefits, including habitat and food for pollinators.

#### B. Installation

All landscaping must be installed according to sound horticultural practices in a manner designed to encourage quick establishment and healthy growth, and per the ANSI A 300 Standard Practice for Tree, Shrub, and other Woody Plant Maintenance, most current edition and parts.

## C. Maintenance

- **1.** Trees and vegetation, irrigation systems, fences, walls, and other landscape elements are considered elements of a development in the same manner as parking, building materials, and other site details. The applicant, developer, landowner, or successors in interest are jointly and severally responsible for the regular maintenance of all landscaping elements in good condition.
- 2. All landscaping must be maintained free from disease, pests, weeds, and litter. All landscape structures such as fences and walls must be repaired and replaced periodically to maintain them in a structurally sound and aesthetically pleasing condition.
- **3.** Any landscape element that dies, or is otherwise removed or seriously damaged, must be removed and replaced within 30 days of the beginning of the growing season.
- **4.** Proper mulching is required to maintain required trees.

#### 11.2 LANDSCAPE DESIGN STANDARDS

#### A. Recommended Minimum Planting Sizes

- 1. Broadleaf trees should have a minimum trunk caliper as follows:
  - a. Small trees: 2 inch caliper
  - b. Medium and large trees: 2 to 3 inch caliper
- 2. Coniferous trees should have a minimum height of six feet at planting.
- **3.** Single stem ornamental trees should have a minimum trunk size of two inches in caliper at planting. Multiple stem ornamental trees should have a minimum height of seven feet at planting.
- 4. Shrubs should have minimum height of 18 inches at planting.

#### B. Trees in Tree Belt

All trees planted within the tree belt must meet the following:

- 1. Trees must be a single stem tree form.
- 2. No clumps, shrubs, coniferous, or low branching habits.
- **3.** Trees must be cultivated from a northern seed source (plant hardiness zone 2a-5b range) and harvested as balled and burlapped.
- 4. Only trees that mature to 30 feet in height or less can be planted under single or triple phase utility wires.
- 5. Bare root is acceptable planting stock only when approved by the City Arborist.

### C. Energy Conservation

Plant material placement should be designed to reduce the energy consumption needs of the development through passive heating and cooling strategies.

### D. Species Diversity

Diversity among required plant material is required for visual interest and to reduce the risk of losing a large population of plants due to disease. Table 11-A: Plant Diversity Requirements indicates the percentage of diversity required based on the total quantity of species being used. (For example, if a development requires 45 broadleaf trees, no more than 18 trees (40%) can be of one species, and there must be a minimum of five different species within the 45 trees.) When the calculation of plant diversity requirements results in a fraction, the fraction is rounded up.

TABLE 11-A: PLANT DIVERSITY REQUIREMENTS		
Total Number of Plants per Plant Type	Maximum Number of One Species	Minimum Number of Species
1-3	100%	1
4-7	60%	2
8-13	45%	3
14-22	40%	5
23-35	25%	8
36-50	30%	10
50+	15%	15

### 11.3 PLANNING BOARD EXCEPTIONS TO LANDSCAPE STANDARDS

The Planning Board, during review of the landscape plan, may allow exceptions to on-site landscape standards if such exceptions meet some or all of the following standards:

A. There are unusual topographic constraints and/or sight restrictions on the site.

- **B.** Existing plant materials, walls, fences, or the topography of the site and its surroundings make the required landscaping or screening less necessary but meet the intent of this Ordinance.
- C. The exceptions would preserve existing on-site stands of trees and/or other plant materials.
- **D.** Exceptions to the requirements are needed to accommodate additional site amenities, such as public seating or an outdoor plaza.
- **E.** The exceptions improve ingress/egress to the site.

### 11.4 REQUIRED SITE LANDSCAPE

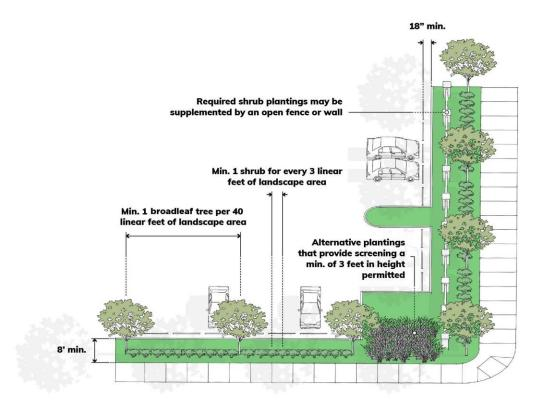
This section does not apply to single-family, single-family - attached, and two-family dwellings.

- **A.** All portions of a lot not covered by structures or paved surfaces must be landscaped with trees, shrubs, live groundcover, and other plantings. Rain gardens, bioswales, and similar stormwater management landscape elements also meet this requirement.
- B. All existing plantings that are maintained on a site may be counted toward any required on-site landscape.
- **C.** Where a structure is setback ten feet or more from a front or corner side lot line, the setback areas must be planted with a minimum of one broadleaf tree or two ornamental trees and five shrubs for every 30 linear feet of setback area.
  - 1. This does not apply to townhouse dwellings.
  - 2. This does not apply where a parking lot is located in front of the structure and abuts a street. The requirements of Section 11.5 control.

#### 11.5 REQUIRED PARKING LOT LANDSCAPE ABUTTING A STREET

Landscape is required along all edges of a parking lot that abut a street, whether the parking lot is a principal use of the site or an accessory parking lot to a principal use. The landscape treatment must run the full length of that edge, except for required access points. The landscaped area must be improved as follows:

- A. The landscape area must be a minimum of eight feet in width.
- **B.** There must be a minimum linear clear distance of 18 inches between any wheels stops or curbs to accommodate vehicle bumper overhang. This area is not included in the minimum landscape area of item A above calculation.
- **C.** A minimum of one broadleaf tree must be planted for every 40 linear feet of landscape area, spaced linearly oncenter. As part of the landscape plan approval, trees may be spaced at various intervals based on specific site requirements, but the total number of trees planted must be no less than one per 40 linear feet of landscape area.
- **D.** A minimum of one shrub must be planted for every three linear feet of landscape area, spaced linearly on-center. This may be supplemented by an open fence or wall. Any one or combination of the following alternatives to shrub plantings are also permitted:
  - **1.** The landscape area may be planted with a mix of shrubs, perennials, native grasses, and other planting types that provide screening of a minimum of three feet in height.
  - 2. Stormwater management techniques, such as rain gardens and bioswales, that provide screening of a minimum of three feet in height.
- E. Landscape areas outside of shrub masses must be planted in live groundcover, perennials, grass, or trees.
- **F.** Fences or walls included in the perimeter landscape treatment must be constructed of high quality, durable materials such as masonry, stone, brick, iron, or any combination thereof.



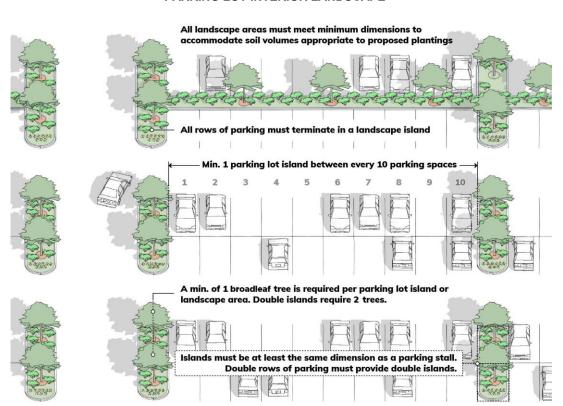
### PARKING LOT LANDSCAPE ABUTTING A STREET

# 11.6 REQUIRED PARKING LOT INTERIOR LANDSCAPE

Any parking lot of 15 spaces or more, whether a principal use of the site or an accessory parking lot to a principal use, interior parking lot landscape is required.

- **A.** One parking lot island must be provided at a minimum between every ten parking spaces. As part of the landscape plan approval, parking lot island locations may be varied based on specific site requirements or design scheme, but the total number of islands must be no less than the amount required of one island for every ten spaces.
- **B.** Parking lot islands must be, at minimum, the same dimension as a parking stall. Double rows of parking must provide parking lot islands that are, at minimum, the same dimension as the double row.
- **C.** A minimum of one broadleaf tree must be provided for every parking lot island or landscape area. Where a parking lot island is the same dimension as a double row of parking, two broadleaf trees are required. The remaining area of a parking lot island must be planted in ornamental trees, live groundcover, shrubs, perennials, or grass.
- **D.** The minimum total landscape area of a parking lot, including parking lot islands, must be 10% of the total parking lot area. All landscape areas must meet a minimum dimension to accommodate soil volumes appropriate to proposed plantings. Parking lot landscape area along a street, as required in Section 11.5, is excluded from the calculation of total parking lot area and total parking lot landscape.

- **E.** All rows of parking spaces must terminate in a landscape area. Rows of parking containing 20 or more spaces must terminate in a landscape area a minimum of 300 square feet in area, to accommodate larger broadleaf tree species.
- **F.** The use of stormwater management elements, such as sunken islands, perforated curbs, rain gardens and bioswales, is encouraged in landscape areas. When a parking lot island is designed for stormwater management, the tree requirement may be exempted as part of landscape plan approval when it is determined that trees may not thrive as part of such design.
- **G.** Interior parking lot landscape is encouraged to coordinate with the design of parking lot lighting, to avoid conflicts between lighting and plant material that may result in the need for pruning or topping of required plant material.



#### PARKING LOT INTERIOR LANDSCAPE

## 11.7 BUFFER YARD REQUIREMENTS

Buffer yards are located within rear and interior side setbacks, and must be reserved for planting material and screening as required by this section. No parking spaces or accessory structures are permitted within the required buffer yard.

### A. Interior Side Setback Buffer Yards

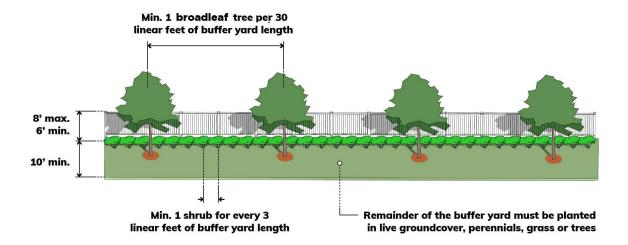
- 1. Interior side setback buffer yards are required in the following situations:
  - a. Where a multi-family dwelling abuts a single-family, two-family, or townhouse dwelling.
  - **b.** Where a nonresidential use is located within a residential district. This does not include parks/playgrounds.
  - **c.** Where a nonresidential district abuts a residential district. This does not include the INST-PR District or parks/playgrounds.

- 2. The minimum size and improvement of interior side setback buffer yards is as follows:
  - **a.** The buffer yard must be a minimum of ten feet in width.
  - **b.** A solid fence or wall a minimum of six feet and a maximum of eight feet in height must be erected along 100% of the yard length.
  - **c.** One broadleaf tree is required for every 30 linear feet of buffer yard length. As part of the landscape plan approval, trees may be spaced at various intervals based on specific site requirements, but the total number of trees planted must be no less than one per 30 linear feet of buffer yard length.
  - **d.** One shrub must be planted for every three linear feet of landscape area, spaced linearly. As part of the landscape plan approval, shrubs may be spaced at various intervals based on specific site requirements, but the total number of shrubs planted must be no less than one per three linear feet of buffer yard length.
  - e. The remainder of the buffer yard must be planted in live groundcover, perennials, grass, or trees.

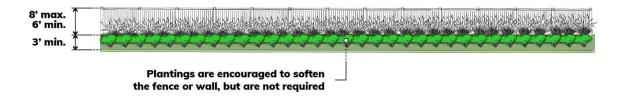
### B. Rear Setback Buffer Yards

- 1. Rear setback buffer yards are required in the following situations:
  - a. Where a multi-family dwelling abuts a single-family, two-family, or townhouse dwelling.
  - **b.** Where a nonresidential use is located within a residential district. This does not include parks/playgrounds.
  - **c.** Where a nonresidential district abuts a residential district. This does not include the INST-PR District or parks/playgrounds.
- 2. The rear setback buffer yard for lots of more than 90 feet of lot depth are must meet the following buffer yard requirements:
  - **a.** A buffer yard must be a minimum of ten feet in width.
  - **b.** One broadleaf tree is required for every 30 linear feet of buffer yard length. As part of the landscape plan approval, trees may be spaced at various intervals based on specific site requirements, but the total number of trees planted must be no less than one per 30 linear feet of buffer yard length.
  - **c.** A solid fence or wall a minimum of six feet and a maximum of eight feet in height must be erected along 100% of the yard length.
  - **d.** One shrub, which must reach a minimum of three feet in height at maturity, must be planted for every three linear feet of landscape area, spaced linearly. As part of the landscape plan approval, shrubs may be spaced at various intervals based on specific site requirements, but the total number of shrubs planted must be no less than one per three linear feet of buffer yard length.
  - **e.** The remainder of the buffer yard must be planted in live groundcover, perennials, grass, or trees.
- **3.** The rear buffer yard for lots of 90 feet or less of lot depth are required to provide a solid fence or wall a minimum of six feet and a maximum of eight feet in height, erected along 100% of the rear setback buffer yard length and located at the rear lot line. The rear buffer yard must be three feet in depth. Plantings are encouraged to soften the effect of the fence or wall, but are not required.

#### **BUFFER YARD**



### REAR BUFFER YARD EXCEPTION - LOTS 90 FEET OR LESS IN DEPTH



### 11.8 STREET TREES AND ON-SITE TREES

## A. Purpose

In order to preserve and expand the urban forest, broadleaf trees are required to be planted both on-site and/or in the tree belt of rights-of-way. Table 11-B: Required Broadleaf Tree Planting lists the requirements for each district. Existing trees in the tree belt are counted toward this required minimum number.

## B. Applicability

This section and Table 11-B: Required Broadleaf Tree Planting applies only to new construction as of the effective date of this Ordinance, April 4, 2022.

### C. Requirements

- 1. Single-family, single-family attached, and two-family dwellings may be exempt from required tree belt plantings with the permission of the Department of Public Works.
- 2. All trees planted within the tree belt and anywhere within the right-of-way require approval of the Department of Public Works. All plantings in the tree belt must follow Department of Public Works standards. When planting within the tree belt, all invasive species ranked high or very high by New York State must be removed.
- 3. No trees planted may interfere with pedestrian, bicycle, or vehicle traffic.
- **4.** All trees within the tree belt must be spaced a minimum of 30 feet apart.
- 5. On-site trees must be planted by the applicant for new construction. Once the individual lots are sold, the trees are the responsibility of the property owner if the property owner is not the applicant. Trees planted within

the tree belt and right-of-way become Department of Public Works property and responsibility. Maintenance requests for trees planted within the tree belt and right-of-way can be submitted to the Department of Public Works.

6. Required on-site trees are in addition to any trees required by landscaping regulations of this Article.

TA	ABLE 11-B: REQUIRED BROADLEAF TREE PLANTING		
District	On-Site Trees	Trees in Tree Belt per Linear Foot of Lot Frontage Abutting the Tree Belt	
Residential Subdivision	None	1 per 40' linear feet along public or private streets	
RR	None	1 per 40' linear feet	
SR	None	1 per 40' linear feet	
UR-1	None	1 per 40' linear feet	
UR-2	None	1 per 40' linear feet	
UR-3	None	1 per 40' linear feet	
UR-4	None	1 per 40' linear feet	
R-MHP	None	1 per 40' linear feet	
NCU	None	1 per 40' linear feet	
AC	None	1 per 40' linear feet	
UN	None	1 per 40' linear feet	
NC	None	1 per 40' linear feet	
UC	None	1 per 40' linear feet	
OMB	2 per acre of site	1 per 40' linear feet	
WRB	2 per acre of site	1 per 40' linear feet	
GC-U	None	1 per 40' linear feet	
GC-R	2 per acre of site	1 per 40' linear feet	
INST-ED	2 per acre of site	1 per 40' linear feet	
INST-HTR	2 per acre of site	None	
INST-MP	2 per acre of site	1 per 40' linear feet	
INST-PR	None	None	
IND-L	2 per acre of site	1 per 40' linear feet	
IND-G	2 per acre of site	1 per 40' linear feet	
IND-X	None	None	

## 11.9 TREE PRESERVATION

### A. Intent

Existing significant trees should be preserved to the maximum extent feasible. Where preservation is not feasible, trees that are removed should be replaced on-site with comparative native trees that will provide the same benefit in accordance with this section.

### B. Applicability

- 1. These standards apply to all multi-family dwelling, nonresidential, and mixed-use developments.
- 2. The tree preservation requirements of this section apply only to on-site trees. It does not apply to trees within the tree belt or right-of-way.
- **3.** Trees that are dead or dying as certified by a qualified arborist, or are a species deemed to be undesirable by the City, or are found to be a threat to public safety are exempt from these provisions..

# C. Site Plan Review: Tree Survey or Plan Requirement

As part of site plan review, a tree survey depicting the species, size, location, and condition of any existing significant trees on the site by a land surveyor or registered arborist is required, including a preservation and replacement plan to demonstrate compliance with these standards. An applicant may use an aerial survey to estimate canopy coverage of the site, including the use of randomly selected sample plots within the survey area, to determine typical canopy coverage. The aerial survey may include species for the area covered by the aerial survey.

## D. Landscape Credit

Existing significant trees preserved on a site that are of good health are credited towards fulfillment of the landscape requirements of this Ordinance with the exception of required parking lot islands. Every significant tree that is preserved within a required landscape area is credited as two required trees. A tree may only be credited once.

#### E. Permitted Tree Removal

- 1. As part of landscape plan approval, the Planning Board may permit removal of significant trees. Removal of a significant tree or trees must be indicated on the landscape plan, which must also indicate the replacement planting plan. As part of the landscape plan submittal, a certified arborist must certify the reasons for the removal of the tree.
- 2. When removal is requested and no landscape plan is required, the Chair of the Planning Board, in consultation with Planning Department staff, has the authority to grant permission to remove a significant tree. In order to receive permission to remove a significant tree, the Chair and staff may consider the following factors among others:
  - **a.** The tree poses a hazard. In order to verify that a hazard exists, the Chair may require a tree hazard assessment to be performed by a qualified arborist.
  - **b.** The tree is planted too close to an existing structure, such that it is either damaging or has the clear potential to damage the structure.
  - c. The roots of the tree are causing irreparable damage to paved areas or sewer and plumbing lines.
  - **d.** The tree has an incurable disease or pest infestation that cannot be eliminated. The Chair may require this condition to be verified by a qualified arborist.
  - **e.** The tree has been damaged to the point that it cannot recover and grow properly, or it will grow in a misshapen or unsightly manner.
  - f. The removal of the tree is necessary to carry out construction in compliance with approved plans.
  - **g.** The tree is an invasive species ranked by New York State from high to very high.

### F. Tree Replacement or Mitigation

- 1. If a significant tree is removed according to an approved landscape plan in accordance with this section, or is removed or damaged during clearing, grading, or construction, the applicant must replace the removed or damaged trees. If a replacement planting plan is not already approved as part of the landscape plan, a replacement planting plan must be approved by the Planning Board or the Chair of the Planning Board in consultation with Planning Department staff.
- 2. The Planning Board or the Chair of the Planning Board in consultation with Planning Department staff may allow trees to be replaced with other types of landscape if one or more of the following conditions are met:
  - **a.** There is no suitable location on the property for a replacement tree, and there is not available canopy space and/or additional soil volume to support additional trees.
  - b. If a replacement tree would be out of character in conjunction with an approved landscape plan.

#### **G.** Construction Protection

The following standards must be must be detailed in the plan set and followed during construction to protect significant trees:

- 1. During construction all standards from the following must be implemented and followed to protect significant trees:
  - **a.** ANSI A300 (Part 5)-2012: Management of Trees and Shrubs During Site Planning, Site Development, and Construction, most current edition.
  - **b.** International Society of Arboriculture Best Management Practices (BMP) Managing Trees During Construction, most current edition.
- 2. During construction, the applicant must prevent the cleaning of equipment or material or the storage and disposal of waste material, such as paints, oils, solvents, asphalt, concrete, motor oil, or any other material, potentially harmful to the tree within the required protection zone of any protected tree. Nothing within this section is interpreted as an authorization to ignore or violate applicable federal or state hazardous waste laws.
- **3.** Trees located on public property, including the tree belt, must be protected and may not be cut, damaged, or removed without first obtaining approval from the Department of Public Works.

### H. Clear-Cutting of Forest Prohibited

Clear-cutting, which is the felling and removal of all trees or nearly all trees from a given tract of land, is prohibited unless specifically permitted by the Planning Board and a land disturbance activity permit is issued per Section 13.7.

## **Appendix C. Definition of Terms**

**Arborist:** An individual engaged in the profession of arboriculture who, through experience, education, and related training, possesses the competence to provide for or supervise the management of trees and other woody plants.

**Branch:** A shoot or stem growing from a parent tree.

**Caliper:** The diameter of a sapling or young tree, measured at a point six (6") inches above the ground line. Caliper measurement is used only for trees with a diameter of four (4") inches or less.

**Crown:** Upper part of tree (leaves and branches) measured from the lowest branch on the trunk to the top of the tree.

**CSS (campus sustainability subcommittee):** A subcommittee of the Institutional Policy and Planning Committee, the function of the CSS is to research, review, recommend, and help support the implementation of sustainability policies and procedures in such areas as waste and recycling, academics, transportation, green building, food systems, climate and energy, landscape and ecosystem management, community, diversity and equity, and communication and assessment at Skidmore College.

**D.B.H (diameter at breast height):** Measurement of tree trunk diameter at 4.5 feet above ground.

**GIS (Geographic Information Systems):** GIS is a combination of information, techniques, software, and creativity to present, analyze, manipulate, and interact with data that is geographically referenced.

**Grade:** A datum or reference level, specifically ground level.

**Invasive species:** A plant, fungus, or animal species that is not native to a specific location, and which has a tendency to spread to a degree believed to cause damage to the environment, human economy or human health.

**Interfering branches:** Crossing, rubbing, or upright branches that have the potential to damage tree structure and/or health.

**Lands management plan:** The Skidmore College Lands Management Plan will consist of a comprehensive assessment of college-owned land and will create specific land use policies and practices for each parcel, ensuring proper stewardship of undeveloped lands.

**Pruning:** The selective removal of plant parts to meet specific goals and objectives.

**Tree belt:** a strip of ground lying between the sidewalk line and the curb line, usually turfed, and commonly planted with shade trees. called also tree lawn.

**Tree protection plan:** A map and supporting documentation that describes, for a particular site, where existing trees are to be retained.

**Tree protection zone:** An area surrounding the trunk of a tree to protect the roots, soil, and crown to ensure future tree health.